

Figure 4-1 Proposed Pullouts and Scenic Overlooks for Alternative 2B

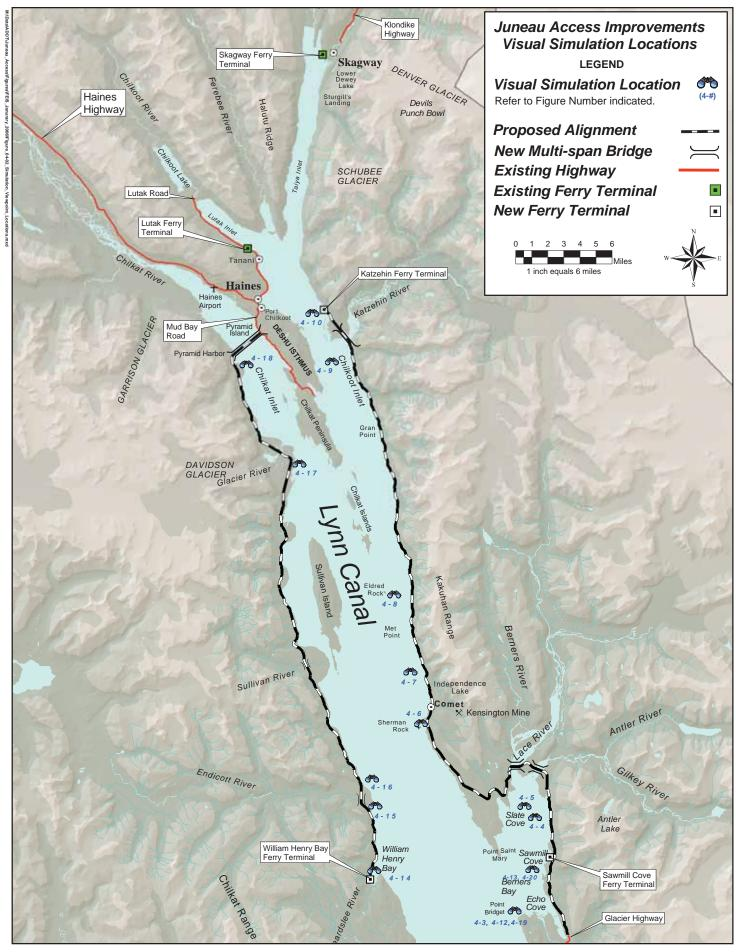


Figure 4-2 Visual Simulation Locations in Lynn Canal






See Figure 4-2 for location





See Figure 4-2 for location





See Figure 4-2 for location

FILE: P:\AKDOT\sims\layouts\revised draft 8x11 4-23-2004\ELVP_12.PDF





See Figure 4-2 for location









See Figure 4-2 for location





See Figure 4-2 for location





See Figure 4-2 for location

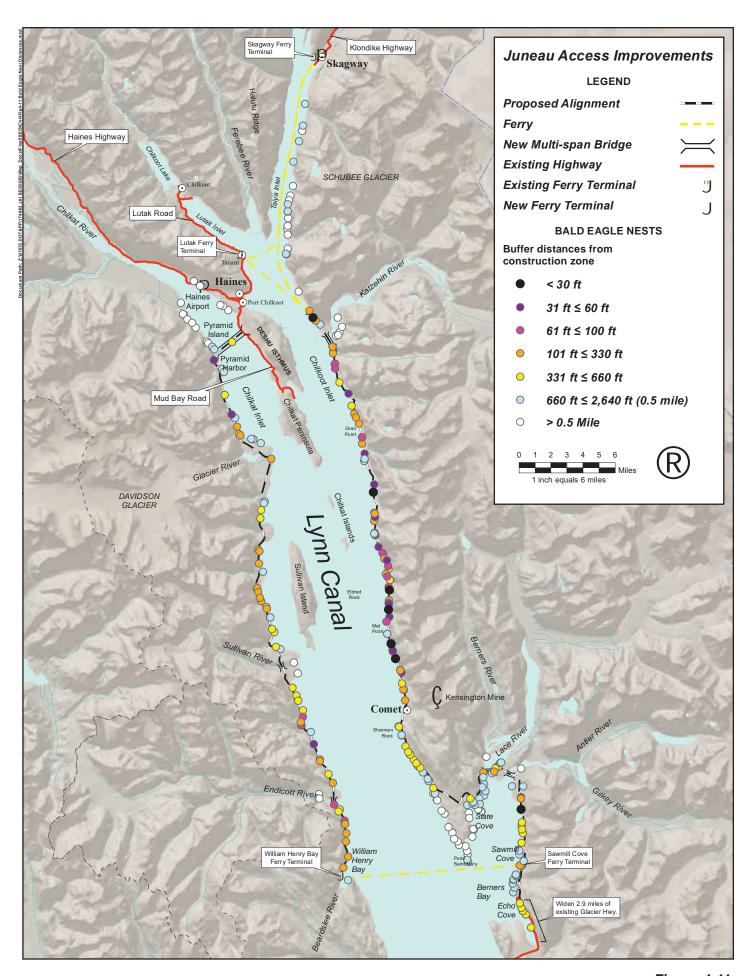


Figure 4-11 Bald Eagle Nest Distances from Alignment Centerline

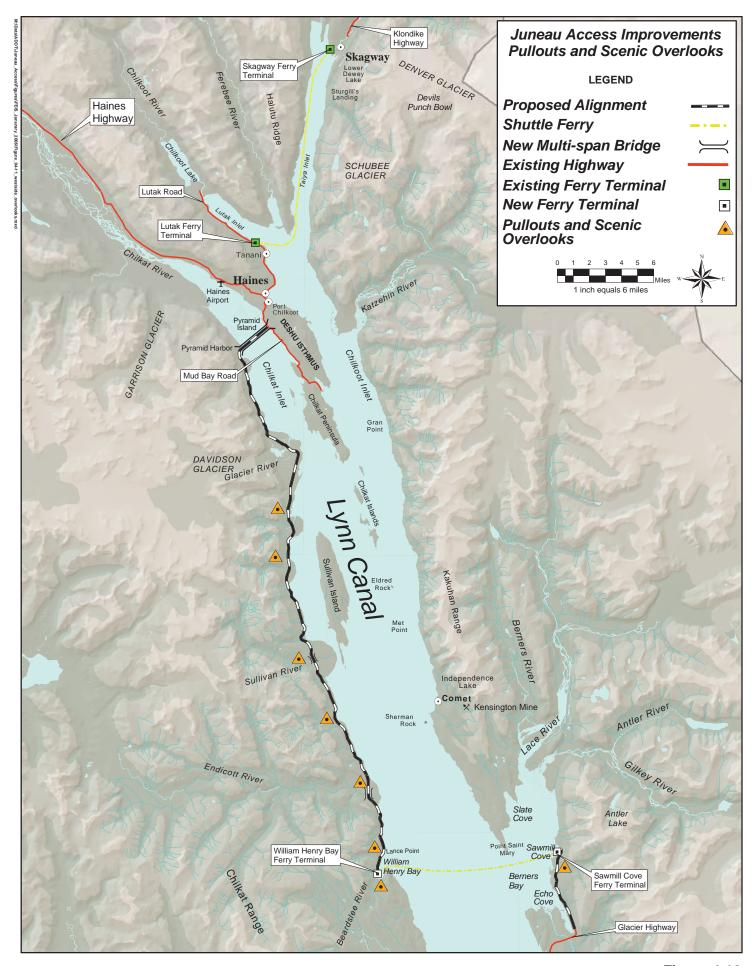


Figure 4-12 Proposed Pullouts and Scenic Overlooks for Alternative 3





See Figure 4-2 for location

AFFECTED ENVIRONMENT





See Figure 4-2 for location





See Figure 4-2 for location





See Figure 4-2 for location





See Figure 4-2 for location





See Figure 4-2 for location





See Figure 4-2 for location





See Figure 4-2 for location

AFFECTED ENVIRONMENT



See Figure 4-2 for location